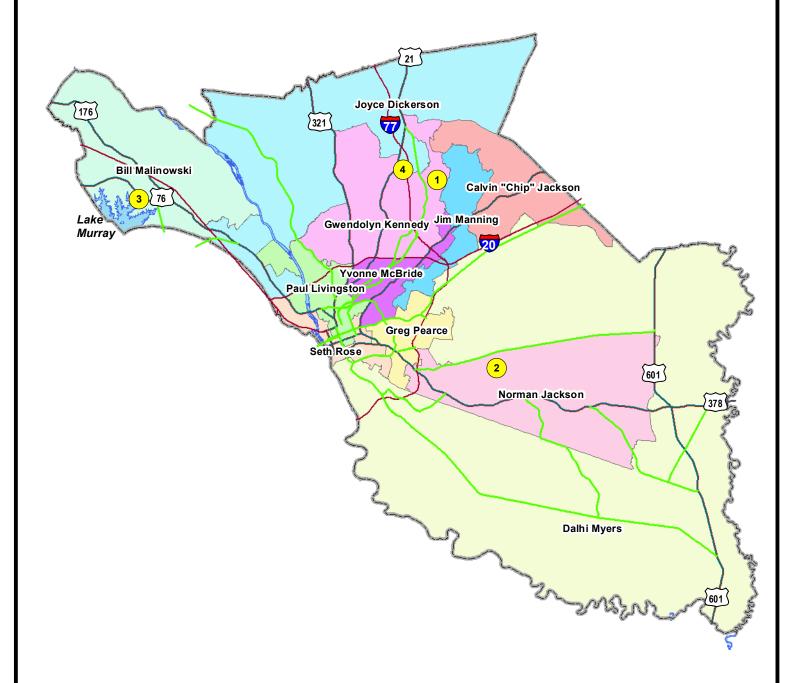
RICHLAND COUNTY PLANNING COMMISSION



May 1, 2017 1:00 p.m.

RICHLAND COUNTY PLANNING COMMISSION MAY 1, 2017



	APPLICANT	TMS NO.	LOCATION	DISTRICT
1. 17-006 MA	lan Phillips	R20200-01-39	2630 Clemson Road	Kennedy
2. 17-010 MA	Beverly Rabon	R22015-03-38	2813 Padget Road	N. Jackson
3. 17-011 MA	Bill Hampton	R02412-01-07	1654 Dutch Fork Road	Malinowski
4. 17-012 MA	Matt Mungo	R14800-04-18	North Pines Road	Kennedy

RICHLAND COUNTY PLANNING COMMISSION

Monday, May 1, 2017
Agenda
1:00 PM
2020 Hampton Street
2nd Floor, Council Chambers

Chairman – Stephen Gilchrist Vice Chairman – Heather Cairns

Beverly Frierson • Christopher Anderson • Prentiss McLaurin
David Tuttle • Wallace Brown • Ed Greenleaf

I.	PUBLIC MEETING CALL TO ORDER	Stephen	Gilchrist,	Chairman
II.	PUBLIC NOTICE ANNOUNCEMENT	Stephen	Gilchrist,	Chairman
III.	CONSENT AGENDA [ACTION]			

- a. PRESENTATION OF MINUTES FOR APPROVAL April 2017 Minutes
- b. ROAD NAMES
- c. MAP AMENDMENTS

 - Case # 17-010 MA
 Beverly Rabon
 RS-HD to RU (9.28 acres)
 2813 Padgett Road
 TMS# R22015-03-38
 PDSD Recommendation Disapproval
 Page 7
 - Case # 17-011 MA
 Bill Hampton
 RU to OI (0.53 acres)
 1654 Dutch Fork Road
 TMS# R02412-01-07
 PDSD Recommendation Approval Page 13
 - 4. Case # 17-012 MA
 Matt Mungo
 RU to RS-MD (65.4 acres)
 North Pines Road
 TMS# R14800-04-18
 PDSD Recommendation Approval
 Page 19

IV. LAND DEVELOPMENT CODE REWRITE [ACTION]

V. CHAIRMAN'S REPORT

VI. PLANNING DIRECTOR'S REPORT

- A. Rob Perry, Richland County Director of Transportation
- B. Report of Council
- C. DRT Report
- D. Upcoming Training Oportunities

VII. ADJOURNMENT

NOTES:

MEETING FORMAT

The Planning Commission uses the consent agenda to approve non-controversial or routine matters by a single motion and vote. If a member of the Planning Commission, the Planning Staff or the general public wants to discuss an item on the consent agenda (at the beginning of the meeting), that item is removed from the consent agenda and considered during the meeting. The Planning Commission then approves the remaining consent agenda items.

Persons wishing to speak on an agenda item are requested to sign the item's sign-in sheet located at the back of County Council Chambers. Meeting attendees are usually given two (2) minutes to speak; the time limit is at the discretion of the Chair of the meeting and may be limited when appropriate.

Speakers' comments should be addressed to the full body. Requests to engage a Commission Member, County staff or applicants in conversation will not be honored. Abusive language is inappropriate.

After persons have spoken, the hearing is closed and brought back to Commission level for discussion and action. There is no further comment permitted from the audience unless requested by the Commission.

ZONING PUBLIC HEARING

The Planning Commission is a recommending body to Richland County Council. Recommendations for "Approval" or "Disapproval" are forwarded to County Council for their consideration at the next Zoning Public Hearing. The Zoning Public Hearing is another opportunity to voice your opinion for or against a rezoning or amendment to the Land Development Code and is open to the public. The County Council Zoning Public Hearing is usually scheduled for the 4th Tuesday of the month at 7:00 p.m. Check the County's website for dates and times.



DEPARTMENT OF PLANNING & DEVELOPMENT SERVICES

2020 Hampton Street • Columbia, S.C. 29204 (803) 576-2190

To: Planning Commission Members, Interested Parties

From: Alfreda W. Tindal, 9-1-1 Addressing Coordinator

Date: April 20, 2017

Subject: May Street Name(s) Approval Request

Pursuant Section 6-29-1200(A) SC Code of Laws requires the Planning Commission to approve street names. Specially, states "...A local planning commission created under the provisions of this chapter shall, by proper certificate, approve and authorize the name of a street or road laid out within the territory over which the commission has jurisdiction..."

Therefore, the proposed street name(s) has/have been reviewed and meet(s) the 9-1-1 Emergency Road Naming Requirements.

Action Requested: The Planning Commission Board Approval of the following street names:

Proposed Street Name (s)	Applicant/ Contact	Development Name/Location	Property TMS #	Council District (Honorable)
Grove Blossom	Patricia Dawkins, HVP3	Proposed Northside @	N/A	Calvin "Chip" Jackson (9)
	Development, LLC	Woodcreek Farms		
2. Orchid Grove				
3. Avon Grove				
4. Ashentree				
5. Barron Meadows				
6. Laurel Meadows				
7. Meadow Green				
8. Spring Meadow				
9. Cardinal Crest				
10. Top View				
11. Sundew				
12. Pleasant Acre				
13. Greenwood Valley				
14. Full Oak				
15. Spreading Oak				
16. Midwood				
17. Magnolia Melody				
18. Spreading Trunk				



Richland County Planning & Development Services Department

Map Amendment Staff Report

PC MEETING DATE: May 1, 2017 RC PROJECT: 17-006 MA APPLICANT: lan Phillips

LOCATION: 2630 Clemson Road

TAX MAP NUMBER: R20200-01-39
ACREAGE: 3.99 acres
EXISTING ZONING: RS-MD
PROPOSED ZONING: GC

PC SIGN POSTING: April 14, 2017

Staff Recommendation

Disapproval

Background

Zoning History

The original zoning as adopted September 7, 1977 was RS-2 District which became the Residential Single-Family Medium Density (RS-MD) District with the Land Development Code change in 2005.

Zoning History for the General Area

The Office and Institutional District (OI) parcels east of the subject site were approved under Ordinance No. 073-06HR (case number 06-029MA).

The Planned Development District (PDD) parcels south of the subject site were approved under Ordinance No. 024-02HR (case number 02-047MA).

The General Commercial District (GC) parcels north and west of the subject site were approved under Ordinance No. 035-05HR (case number 05-058MA).

The Planned Development District (PDD) parcels southeast of the subject site were approved under Ordinance No. 060-03HR (case number 04-007MA).

The General Commercial District (GC) parcels west of the subject site located at the corner of Longtown Road and Clemson Road were approved under Ordinance No. 035-05HR (case number 05-058MA).

The Light Industrial District (M-1) parcels further west of the subject site were approved under Ordinance No. 019-01HR (case number 01-037MA).

Zoning District Summary

The General Commercial District (GC) is intended to accommodate a variety of commercial and non-residential uses characterized primarily by retail, office, and service establishments oriented primarily to major traffic arteries or extensive areas of predominantly commercial usage.

No minimum lot area, except as required by DHEC. The maximum allowed density for residential uses is sixteen (16) dwelling units per acre.

Based upon a gross density calculation, the maximum number of units for this site is approximately: 63 dwelling units*.

*In calculating the maximum number of dwelling units, site characteristics, restrictions, land used for installation of infrastructure (which often amounts to 20-30% of the site), or application of open space provisions are not taken into consideration.

Direction	Existing Zoning	Use
North:	GC	Undeveloped
South:	PDD/RU	Residential subdivision with commercial/School
East:	OI	Undeveloped
West:	RS-MD	Place of worship

Discussion

Parcel/Area Characteristics

The subject parcel has frontage along Clemson Road. There are sidewalks along this section of Clemson Road. The parcel is undeveloped but contains a nonresidential accessory structure. The immediate area is characterized by residential, institutional, commercial and undeveloped parcels. The parcels north of the subject site is zoned GC and undeveloped. West of the site is a place of worship. South of the site is a PDD with Residential Single-family uses with commercial uses along Clemson Rd. Southeast of the site is Killian Elementary School. The parcel immediately east is undeveloped and wooded.

Public Services

The subject parcel is within the boundaries of School District 5. The Killian Elementary School is located south of the subject parcel on Clemson Road. The Killian fire station (number 27) is located .79 miles southwest of the subject parcel on Farrow Road. There is a fire hydrant located along Clemson Road. Our records indicate that the parcel is located in the City of Columbia's water and sewer service area.

Being within a service area is not a guarantee that services are available to the parcel.

Plans & Policies

The 2015 Richland County Comprehensive Plan, "PUTTING THE PIECES IN PLACE", designates this area as Community Activity Center.

Land Use and Design

Community Activity Centers provide the goods, services, and facilities which are possible only with the critical mass of population provided by a larger community-scale marketshed. These centers supply anchor and junior retailers, smaller retail establishments, office space, and high-density residential uses. Mixed-use developments that integrate higher-density residential uses with nonresidential uses, such as developments that place dwellings over shops, are encouraged. The integration of public spaces within these centers is encouraged. A Community Activity Center may also include uses typical of both neighborhood and community centers, since it may also serve these functions for the surrounding neighborhood or community. Centers should be master-planned and designed in a manner that provides a vertical (multi-story) or horizontal (multiple-uses on a site) mix of uses.

Recommended Land Uses

Primary Land Uses: Large and small format retail centers and shops, grocery stores, restaurants, bars, personal services, multifamily housing located above non-residential uses on ground floor, and public gathering spaces such as plazas.

Secondary Land Uses: Stand-alone multi-family housing, professional offices, and other commercial uses such as drive-through restaurants, convenience stores and gasoline stations.

Traffic Characteristics

The 2015 SCDOT traffic count (Station # 442) located east of the subject parcel on Clemson Road identifies 24,300 Average Daily Trips (ADT's). This segment of Clemson Road is classified as a five lane undivided Minor Arterial road, maintained by SCDOT with a design capacity of 24,800 ADT's. Clemson Road is currently operating at Level of Service (LOS) "C".

There are no planned improvements for this section of Clemson Road through SCDOT. There are planned improvements for this section of Clemson Road through the County Penny Sales Tax program (sidewalk and bikeway enhancements from Longtown Rd to Two Notch Road).

Conclusion

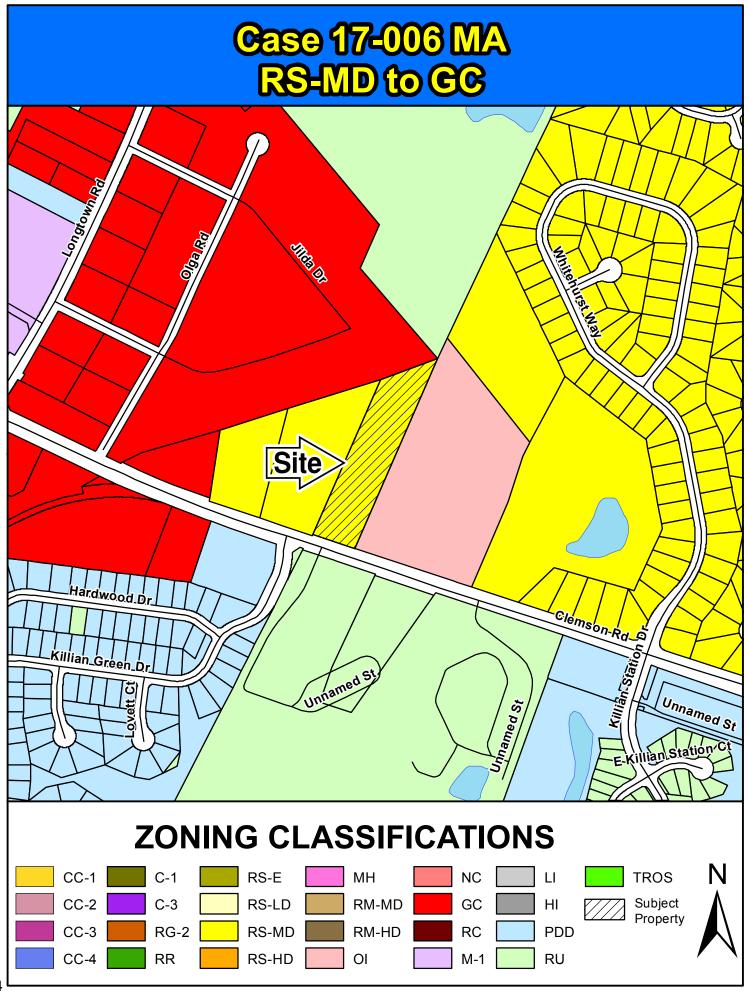
Staff is of the opinion that the proposed rezoning would be inconsistent with the basic objectives outlined in the Comprehensive Plan for areas designated as Community Activity Center. The GC district should be located at the heart of the activity center; while less intensive commercial districts are appropriate as the zoning transitions away from the intersection.

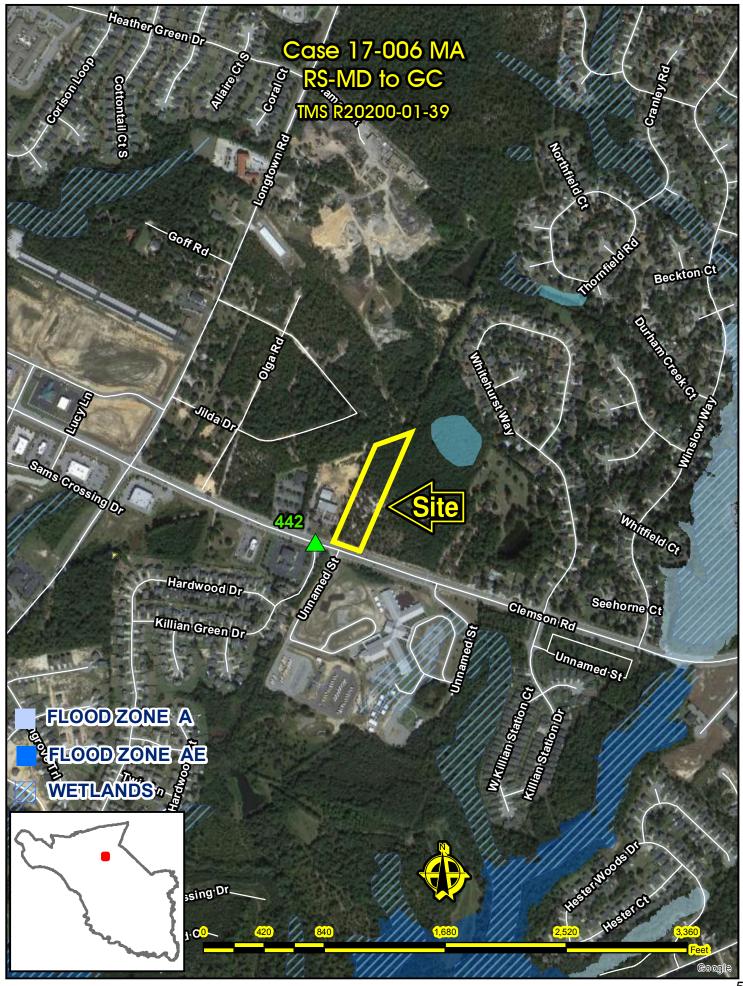
The request can be viewed as being incompatible with the smaller scale commercial and institutional uses along this portion of Clemson Road. As a result, the request would introduce a zoning designation and development which is not consistent with the institutional character of the immediate area.

For these reasons, staff recommends **Disapproval** of this map amendment.

Zoning Public Hearing Date

May 23, 2017.

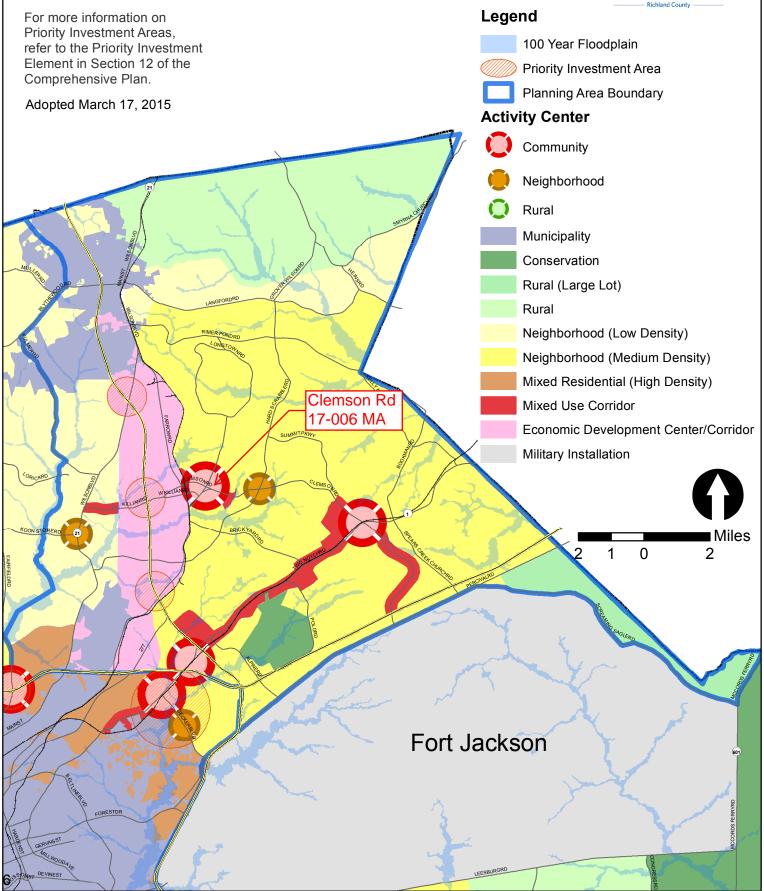




NORTHEAST PLANNING AREA

FUTURE LAND USE & PRIORITY INVESTMENT AREAS







Richland County Planning & Development Services Department

Map Amendment Staff Report

PC MEETING DATE: May 1, 2017
RC PROJECT: 17-010 MA
APPLICANT: Beverly Rabon

LOCATION: 2813 Padgett Road

TAX MAP NUMBER: R22015-03-38
ACREAGE: 9.28 acres
EXISTING ZONING: RS-HD
PROPOSED ZONING: RU

PC SIGN POSTING: April 14, 2017

Staff Recommendation

Disapproval

Background

Zoning History

The original zoning as adopted September 7, 1977 was RS-3 District which became the Residential Single-Family High Density District (RS-HD) with the Land Development Code change in 2005.

Zoning History for the General Area

The Office and Institutional District (OI) parcel east of the subject site was approved under Ordinance No. 055-14HR (case number 06-029MA).

The Residential Single-Family High Density District (RS-HD) parcels north of the subject site were approved under Ordinance No. 019-04HR (case number 04-038MA).

Zoning District Summary

The Rural District (RU) is intended to provide areas for low intensity agricultural uses and very-low density single-family, detached residential home construction. RU zoning is intended to provide for the preservation of open space, farmland and rural areas, and to protect and encourage the integrity of existing rural communities.

Minimum lot area: 33,000 square feet (one acre), or as determined by the DHEC, but in no case shall it be less than 33,000 square feet. Maximum density standard: no more than one (1) principal dwelling unit may be placed on a lot except for permitted accessory dwellings.

Direction	Existing Zoning	Use
North:	RS-2/RS-MD/MH/RR	Residential (City)/Undeveloped/Manufactured Homes
South:	RS-MD/RS-MD	Residential/Undeveloped
East:	MH	Residence
West:	RS-HD	Residence

Discussion

Parcel/Area Characteristics

The subject parcel has frontage along Padgett Road. There are no sidewalks along this section of Padgett Road. The parcel is mostly undeveloped, but contains a residential structure. The immediate area is characterized by residential uses and zoning districts. The parcels north of the subject site are zoned Residential Single-Family Medium Density District, Manufactured Home District (MH) and Rural Residential District (RR). The RS-2 District is located within the City of Columbia's Jurisdiction and is a single family zoning district. The MH District parcels contain manufactured homes. West and South of the site are single-family uses and zoning districts.

Public Services

The subject parcel is within the boundaries of School District 1. Lower Richland High School is 1.7 miles south of the site on Lower Richland Boulevard. The Lower Richland fire station (number 22) is located 1.7 miles south of the subject parcel on Lower Richland Boulevard. There is a fire hydrant located along Padgett Road. Our records indicate that the parcel is located in the City of Columbia's water and sewer service area.

Being within a service area is not a guarantee that services are available to the parcel.

Plans & Policies

The 2015 Richland County Comprehensive Plan, "PUTTING THE PIECES IN PLACE", designates this area as **Neighborhood** (**Medium Density**).

Land Use and Design

Areas include medium-density residential neighborhoods and supporting neighborhood commercial scale development designed in a traditional neighborhood format. These neighborhoods provide a transition from Neighborhood (Low-Density) to more intense Mixed Residential (High-Density) urban environments. Multi-family development should occur near activity centers and within Priority Investment Areas with access to roadways with adequate capacity and multimodal transportation options. Non-residential development may be considered for location along main road corridors and within a contextually-appropriate distance from the intersection of a primary arterial.

Recommended Land Uses

The primary use within this area is medium density residential neighborhoods designed to provide a mix of residential uses and densities within neighborhoods. Neighborhoods should be connected and be designed using traditional grid or modified grid designs. Non-residential uses should be designed to be easily accessible to surrounding neighborhoods via multiple transportation modes.

Traffic Characteristics

The 2016 SCDOT traffic count (Station # 481) located south of the subject parcel on Lower Richland Boulevard identifies 2,100 Average Daily Trips (ADT's). This segment of Lower Richland Boulevard is classified as a 2 lane minor arterial road, maintained by SCDOT with a design capacity of 10,800 ADT's. Lower Richland Boulevard is currently operating at Level of Service (LOS) "A".

The 2016 SCDOT traffic count (Station # 507) located west of the subject parcel on Padgett Road identifies 3,000 Average Daily Trips (ADT's). This segment of Padgett Road is classified as a 2 lane local road, maintained by SCDOT.

A section of Lower Richland Boulevard from Garners Ferry Road to Rabbit Run is part of the Penny Transportation sidewalk project. There is no date set for construction at this time.

There are no planned or programed improvements through SCDOT for this section of Lower Richland Boulevard.

Conclusion

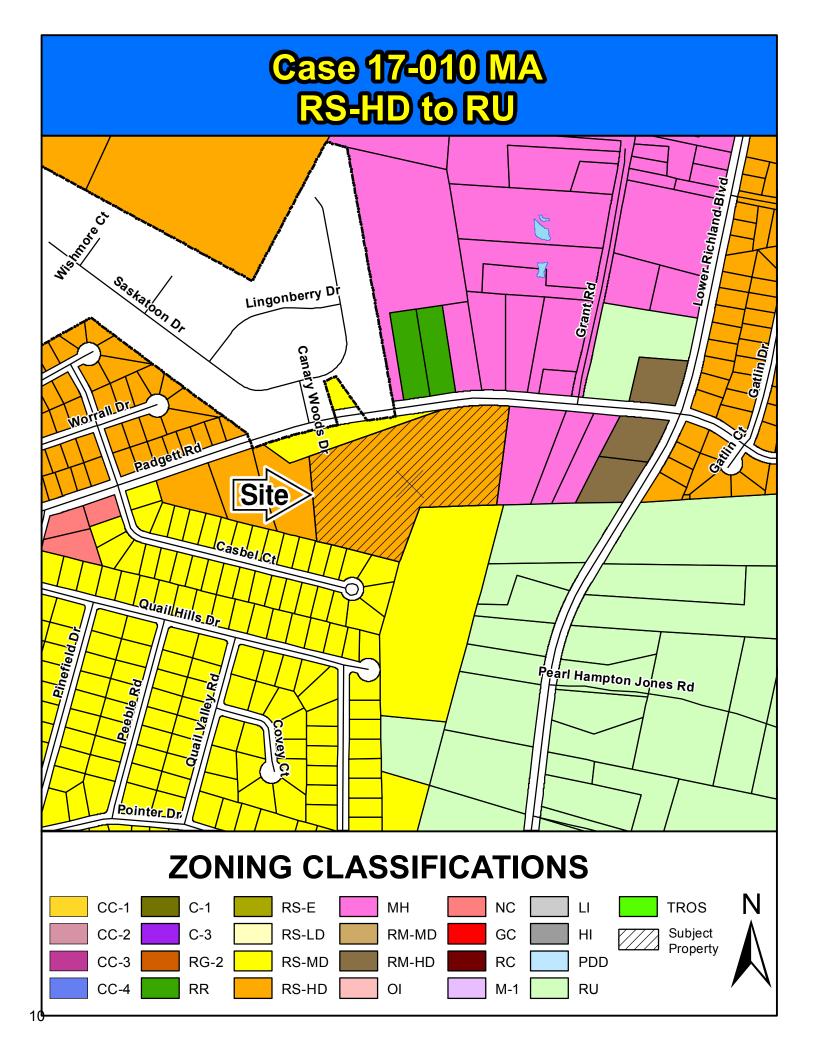
The proposed RU District would not be consistent with the objective for the Neighborhood Medium Density designation outlined in the Comprehensive Plan's Land Use Element, based solely on the desired development pattern.

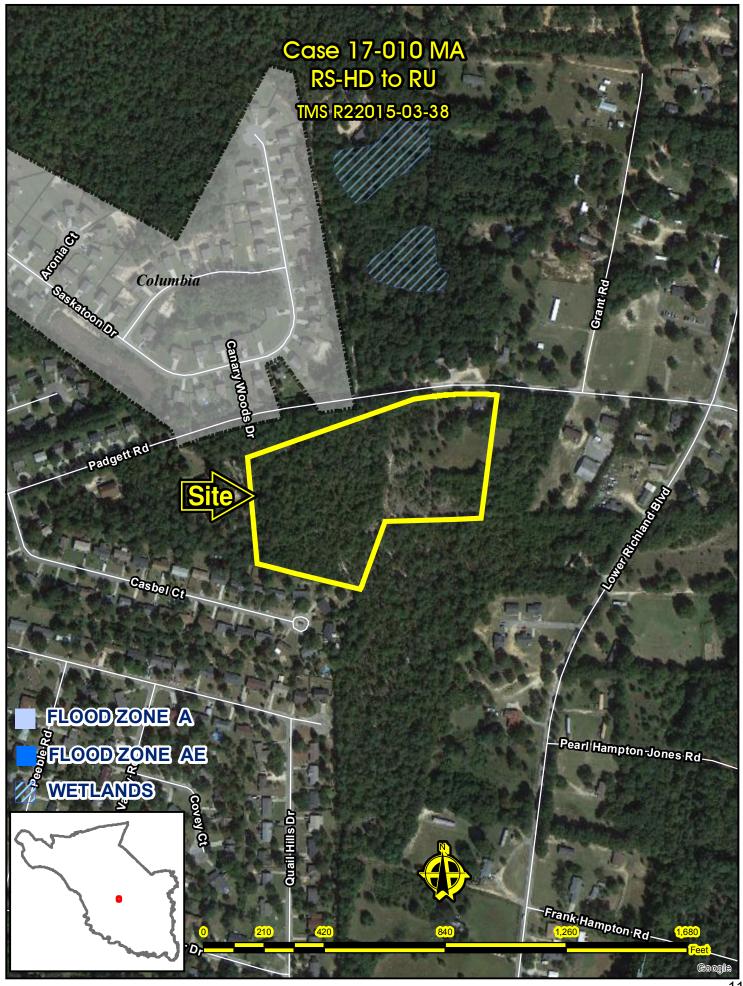
As the RU District allows for uses oriented more towards agriculturally related commercial/industrial uses, open space and large lot developments, it is staff's opinion that this would permit the introduction of uses which would not be in character and could conflict with the residential character that currently exists in the area.

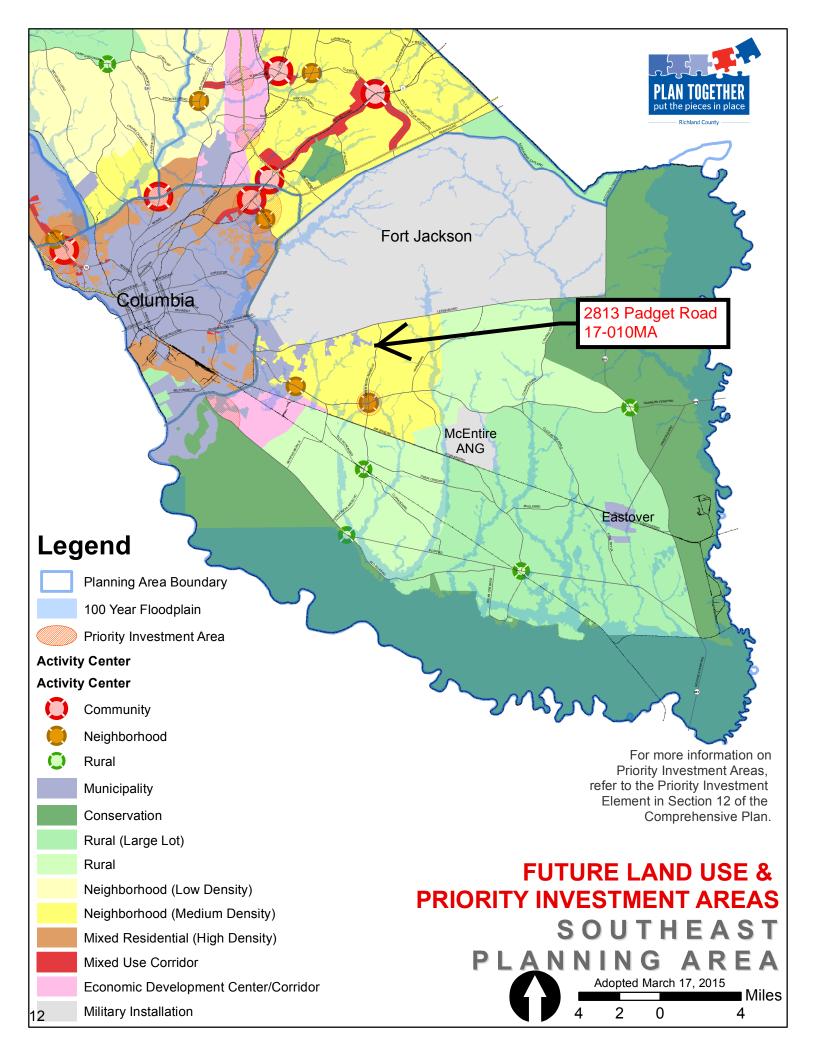
For these reasons, staff recommends **Disapproval** of this map amendment.

Zoning Public Hearing Date

May 23, 2017.









Richland County Planning & Development Services Department

Map Amendment Staff Report

PC MEETING DATE: May 1, 2017
RC PROJECT: 17-011 MA
APPLICANT: Bill Hampton

LOCATION: 1654 Dutch Fork Road

TAX MAP NUMBER: R02412-01-07 ACREAGE: 10.33 acres

EXISTING ZONING: RU PROPOSED ZONING: OI

PC SIGN POSTING: April 14, 2017

Staff Recommendation

Approval

Background

Zoning History

The original zoning as adopted September 7, 1977 was RU District (RU).

Zoning History for the General Area

A parcel north of the site was rezoned from RU to Light Industrial District (M-1) under case number 02-18MA.

A parcel northwest of the site was rezoned from RU to General Commercial District (GC) under case number 05-23MA.

A parcel east of the site was rezoned from RU to General Commercial District (GC) under ordinance number 045-16HR (case number 16-025MA).

A parcel further east of the site was rezoned from RU to General Commercial District (GC) under ordinance number 040-14HR (case number 14-010MA).

Another parcel further east of the site was rezoned from RU to General Commercial District (GC) under ordinance number 021-15HR (case number 15-020MA).

Zoning District Summary

The Office and Institutional District (OI) is intended to accommodate office, institutional, and certain types of residential uses in an area whose characteristics are neither general commercial nor exclusively residential in nature. Certain related structures and uses required to serve the needs of the area are permitted outright or are permitted as special exceptions subject to restrictions and requirements.

Direction	Existing Zoning	Use
North:	GC	Residential/Storage
South:	RS-LD/RU	Place of Worship/Undeveloped
East:	RU	Residence
West:	RU	Drinking Establishment

Discussion

Parcel/Area Characteristics

The parcel contains frontage along Dutch Fork Road. The site contains a residential structure and an accessory structure. Dutch Fork Road is a five-lane undivided minor arterial with sidewalks and few streetlights. The immediate area is primarily characterized by a scattering of residential uses, commercial uses, and undeveloped land. West of the site is a drinking establishment. Immediately north of the site is a residence and boat storage facility. East of the site is a residence and south of the site is a place of worship.

Public Services

The subject parcel is within the boundaries of Lexington/Richland School District Five. Ballentine Elementary School is located 0.47 miles northeast of the subject parcel on Bickley Road.

Water service would be provided by the City of Columbia and sewer service would be provided by Richland County. There is a fire hydrant located east of the site. The Dutch Fork/Ballentine fire station (station number 20) is located on Broad River Road, approximately 1.6 miles east of the subject parcel.

Being within a service area is not a guarantee that services are available to the parcel.

Plans & Policies

The 2014 Richland County Comprehensive Plan, "PUTTING THE PIECES IN PLACE", designates this area as **Neighborhood** (**Medium Density**).

Land Use and Character

Areas include medium-density residential neighborhoods and supporting neighborhood commercial scale development designed in a traditional neighborhood format. These neighborhoods provide a transition from Neighborhood (Low-Density) to more intense Mixed Residential (High-Density) urban environments. Multi-family development should occur near activity centers and within Priority Investment Areas with access to roadways with adequate capacity and multimodal transportation options. Non-residential development may be considered for location along main road corridors and within a contextually-appropriate distance from the intersection of a primary arterial.

Desired Development Pattern

The primary use within this area is medium density residential neighborhoods designed to provide a mix of residential uses and densities within neighborhoods. Neighborhoods should be connected and be designed using traditional grid or modified grid designs. Non-residential uses should be designed to be easily accessible to surrounding neighborhoods via multiple transportation modes.

Traffic Characteristics

The 2016 SCDOT traffic count (Station #145) located east of the subject parcel on Dutch Fork Road identifies 23,600 Average Daily Trips (ADT's). Dutch Fork Road is classified as a five lane undivided minor arterial, maintained by SCDOT with a design capacity of 24,800 ADT's. Dutch Fork Road is currently operating at Level of Service (LOS) "C".

A 3.12 mile section of Dutch Fork Road from Twin Gates Road to Three Dog Road, just west of the subject parcel, has been identified for road widening in the COATS 2035 Long Range Transportation Plan (LRTP). There are no planned or programmed improvements for this section of Dutch Fork Road through the County Penny Sales Tax program.

Conclusion

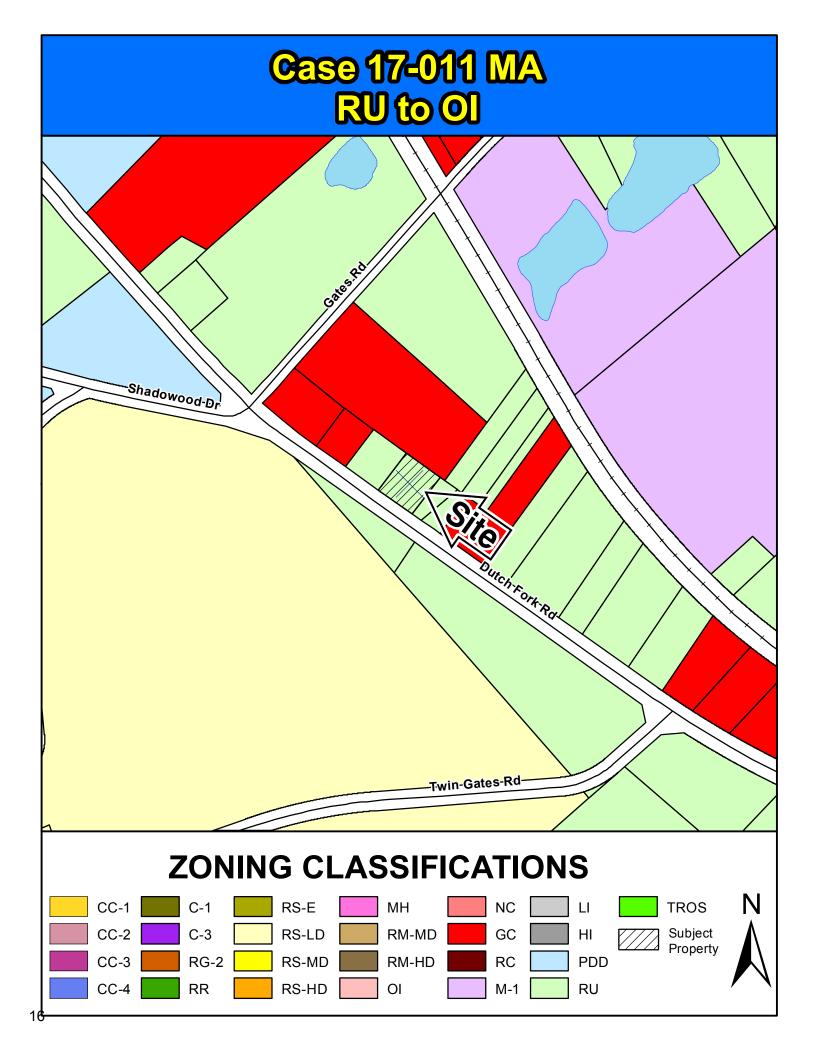
Staff is of the opinion that the proposed rezoning would be consistent with the objectives outlined in the Comprehensive Plan.

According to the Plan, commercial development within Non-residential development may be considered for location along main road corridors and within a contextually-appropriate distance from the intersection of a primary arterial. The subject parcel is located just west of a neighborhood activity center and is located along a main road corridor.

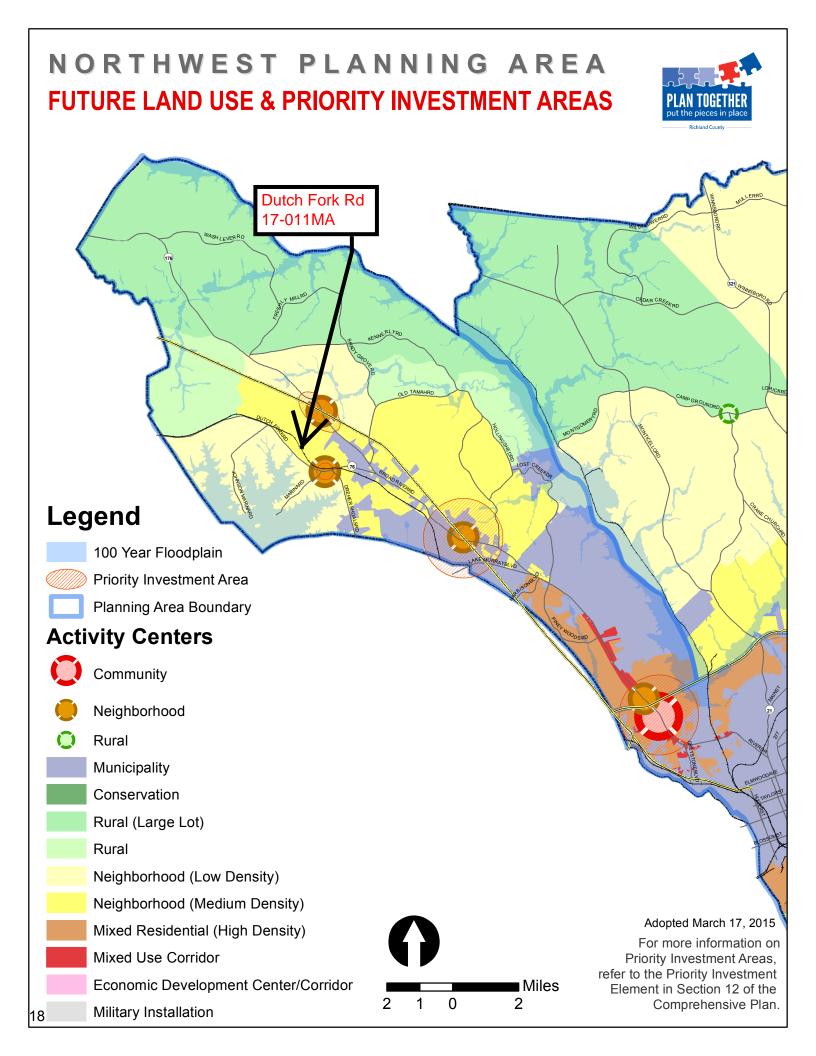
For these reasons, staff recommends **Approval** of this map amendment.

Zoning Public Hearing Date

May 23, 2017.









Richland County Planning & Development Services Department

Map Amendment Staff Report

PC MEETING DATE: May 1, 2017 RC PROJECT: 17-012 MA APPLICANT: Matt Mungo

LOCATION: North Pines Road

TAX MAP NUMBER: R14800-04-18 ACREAGE: 65.4 acres

EXISTING ZONING: RU
PROPOSED ZONING: RS-MD

PC SIGN POSTING: April 14, 2017

Staff Recommendation

Approval

Background

Zoning History

The original zoning as adopted September 7, 1977 was Rural District (RU).

Zoning History for the General Area

The Planned Development District (PDD) parcels north of the subject site were approved under Ordinance No. 011-06HR (case number 05-108MA).

The Residential Single-Family High Density District (RS-HD) parcels west of the subject site were approved under Ordinance No. 035-05HR (case number 02-053MA).

An adjacent track of Residential Single-Family High Density District (RS-HD) parcels west of the subject site were approved under Ordinance No. 038-04HR (case number 04-051MA).

Zoning District Summary

The Residential Single-Family Medium Density District (RS-MD) is intended as a single family, detached residential district of medium densities, and the requirements for this district are designed to maintain a suitable environment for single family living.

Minimum lot area is 8,500 square feet, or as determined by DHEC. The maximum density standard: no more than one principal dwelling unit may be placed on a lot except for permitted accessory dwellings.

Based upon a gross density calculation*, the maximum number of units for this site is approximately: 335 dwelling unit.

*In calculating the maximum number of dwelling units, site characteristics, restrictions, land used for installation of infrastructure (which often amounts to 20-30% of the site), or application of open space provisions are not taken into consideration.

Direction	Existing Zoning	Use	
North:	PDD	Residential Subdivision	
South:	RU	Undeveloped	
East:	N/A	Interstate I-77	
West:	RS-HD	Residential Subdivisions	

Discussion

Parcel/Area Characteristics

The site has frontage along North Pines Road. There are no sidewalks or streetlights along this section of North Pines Road. The site is undeveloped. The surrounding area is characterized by undeveloped parcels, residential zoning districts and residential uses. The parcel south of the site is undeveloped. North and west of the site are multiple single-family subdivisions. East of the parcel is Interstate 77

Public Services

The Killian fire station (station number 27) is located on Main Street, approximately 1.25 miles southeast of the subject parcel on Farrow Road. There is a fire hydrant along North Pines Road. The Longleaf Middle School is located 1.3 miles east of the subject parcel on Longreen Parkway. Records indicate that the parcel is in the City of Columbia's water and sewer service area.

Being within a service area is not a guarantee that services are available to the parcel.

Plans & Policies

The 2015 Richland County Comprehensive Plan, "PUTTING THE PIECES IN PLACE", designates this area as **Economic Development Center/Corridor**.

Land Use and Design

Concentrated areas of high quality employment facilities, integrated with or adjacent to complementary retail and commercial uses and/or medium-and high-density residential uses. This category encourages development of manufacturing, industrial, flex space, and office uses in locations that will minimally affect surrounding properties. Commercial and residential uses are secondary to employment uses

Desired Development Pattern

Master planned industrial and business parks should include a mix of uses within single developments, including employment, convenience commercial and dining, and housing. These mixed-use employment "campuses" provide opportunities for employees to conveniently shop and dine during normal business hours. Smaller scale, single-use employment developments located along major roads should be designed to appropriately buffer manufacturing and industrial uses from adjacent properties. Secondary commercial and residential uses should be located along primary road corridors proximate to employment centers.

Traffic Characteristics

The 2016 SCDOT traffic count (Station #2221) located east of the subject parcel on Farrow Road identifies 63,400 Average Daily Trips (ADT's). This section of Farrow Road is classified as a two lane undivided collector road, maintained by SCDOT with a design capacity of 8,600 ADT's. This segment of Farrow Road is currently operating at Level of Service (LOS) "F".

There are programmed improvements for this section of Farrow Road through SCDOT from North Pines Road to Hard Scrabble Road (widening from 2 to 5 lanes). There are no planned or programed improvements through the County Penny Sales Tax program.

The 2016 SCDOT traffic count (Station #443) located south of the subject parcel on Killian Road identifies 11,300 Average Daily Trips (ADT's). This section of Killian Road is classified as a two lane undivided minor arterial road, maintained by SCDOT with a design capacity of 10, 800 ADT's. This segment of Killian Road is currently operating at Level of Service (LOS) "F".

There are programmed improvements for this section of Farrow Road through SCDOT at the intersection of Wilson Boulevard and Killian Road. This project includes improvements to the intersection angle, adding turn lanes to each approach, and signalizing the intersection. There are no planned or programed improvements through the County Penny Sales Tax program.

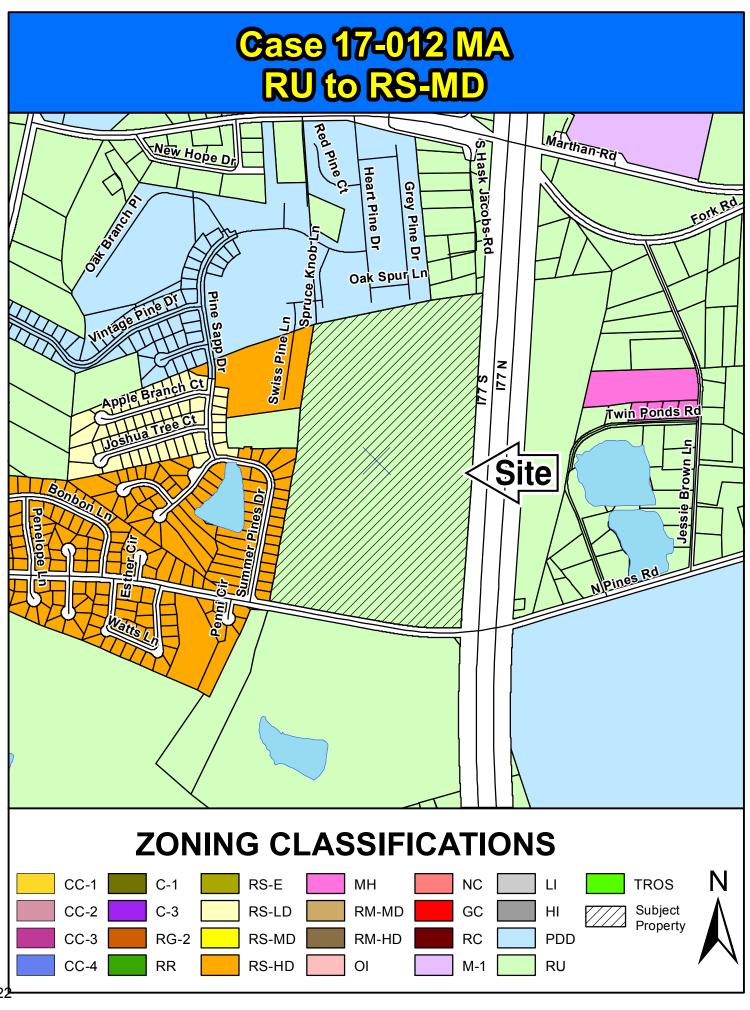
Conclusion

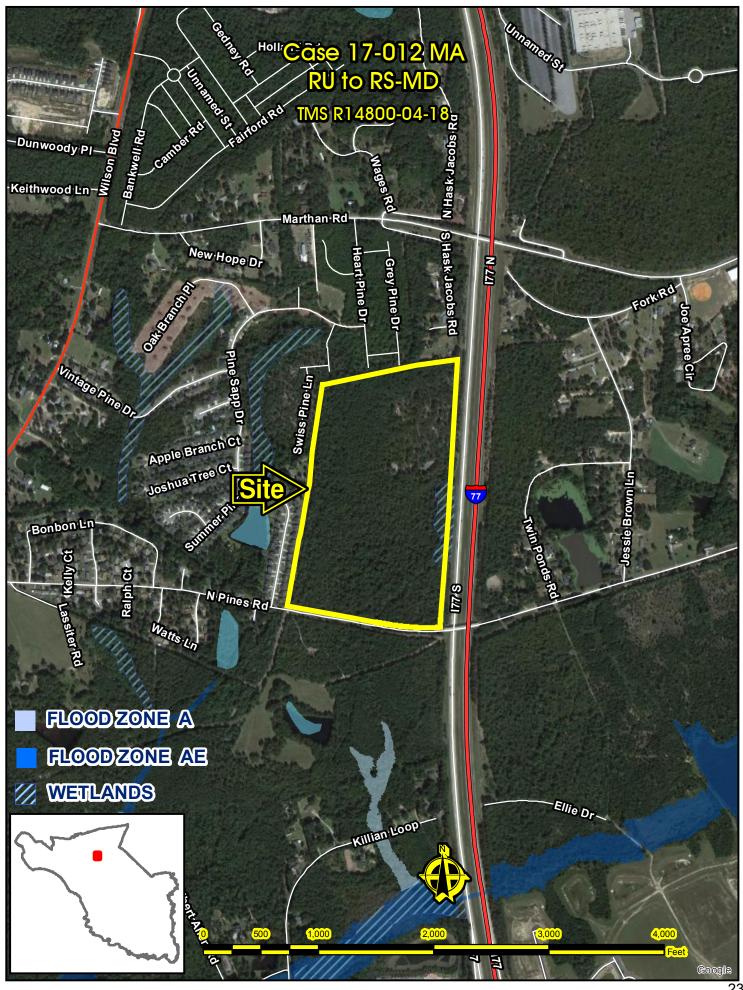
Staff is of the opinion that the proposed rezoning would be consistent with the objectives of the 2015 Comprehensive Plan. While the plan encourages manufacturing, industrial, flex space, and office development within this designation, it also desires that the location of these uses will have a minimal impact on the surrounding properties. The character and development of the surrounding properties suggests that employment use will have a negative impact; the Plan's secondary designation of residential uses therefore is appropriate.

For these reasons, staff recommends **Approval** of this map amendment.

Zoning Public Hearing Date

May 23, 2017.

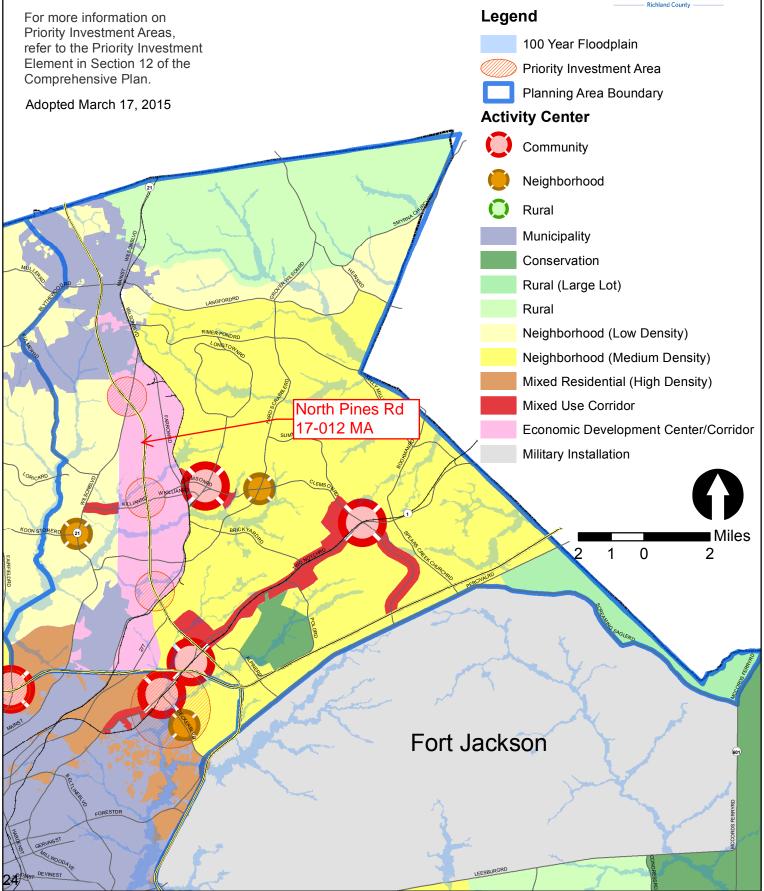




NORTHEAST PLANNING AREA

FUTURE LAND USE & PRIORITY INVESTMENT AREAS





RICHLAND COUNTY GOVERNMENT



Planning and Development Services Department

PLANNING DIRECTOR'S REPORT OF COUNCIL ACTIONS ZONING PUBLIC HEARING March 28, 2017 7:00 PM

Call to Order: Honorable Joyce Dickerson, Chair

Additions/Deletions to the Agenda: None

.

Adoption of the Agenda: Adopted.

MAP AMENDMENTS [ACTION]

Case # 16-035 MA; Derrick Harris; RU to LI (1.83 acres); 7708 Fairfield Road TMS# 12000-02-22:

Council unanimously denied the rezoning request.

PDSD Recommendation – Disapproval Planning Commission - Approval (7-0):

Case # 17-02 MA; J. Guadalupe Torres; OI to RS-MD (.34 acres); Inland Drive TMS# R06015-01-20:

Council unanimously approved the rezoning request.

PDSD Recommendation – Approval

Planning Commission - Approval (6-0)

Case # 17-003 MA; Hugo Gonzalez; OI to GC 1.82 acres & 1.77 acres (3.59 total acres); 10958 & 10962 Two Notch Road; TMS# R29000-02-09 & 10

Council unanimously denied the rezoning request.

PDSD Recommendation – Disapproval

Planning Commission - Approval (5-0)

Case # 17-004 MA; Fremont Nelson; OI to RM-HD (.5 acres); 1646 Horseshoe Drive TMS# R17012-01-03

Council unanimously approved the rezoning request.

PDSD Recommendation - Approval

Planning Commission - Approval (5-0)

Case # 17-005 MA; Ryan L. Horton; RU to HI (5 acres); Screaming Eagle Road TMS# R31600-02-20

Council unanimously approved the rezoning request.

PDSD Recommendation – Disapproval

Planning Commission - Approval (6-0)

ADJOURNMENT at 7:33 pm



Development Review Team Project for March 23, 2017 at 1:00 pm in the Admin Conference Room

Project #	Development	Location	Council District	Lots/ Units/ Square Feet	Acres
SD17-006	Woodleigh Park Phases 5-9 TMS # R23200-01-20 Sketch Plan	Hardscrabble Road	9 DV(e	184	43.22
SD17-008	Twin Lakes TMS #R23100-02-07 Sketch Plan	W/S Bombing Range Road	, FOV	79 7 @ Q	20.25

Development Review Team Members

Tracy Hegler, Planning Director

Geonard Price, Deputy Planning Director/Zoning Administrator
William Simon, Engineer II—Development Division Manager
Heather Brown, Assistant Floodplain Administrator
Monica Eustace, Land Development
Tina Robinette, Fire Marshal